# Illinois Environmental Protection Agency



1021 North Grand Avenue East, P.O. Box 19276, Springfield, Illinois 62794-9276 – ( 217) 782-3397 James R. Thompson Center, 100 West Randolph, Suite 11-300, Chicago, IL 60601 – (312) 814-6026

ROD R. BLAGOJEVICH, GOVERNOR

DOUGLAS P. SCOTT, DIRECTOR

CLERK'S OFFICE

JUL 1 5 2008

STATE OF ILLINOIS

Pollution Control Board

(217) 782-9817 TDD: (217) 782-9143

ORIGINAL

July 9, 2008

John Therriault, Clerk Illinois Pollution Control Board James R. Thompson Center 100 West Randolph Street, Suite 11-500 Chicago, Illinois 60601 Ac09-3

Re: <u>Illinois Environmental Protection Agency v. Frank H. & Mary Lou Record and Frank Record</u> <u>d/b/a Quality Disposal</u> IEPA File No. 86-08-AC: 0578100005—Fulton County

Dear Mr. Therriault:

Enclosed for filing with the Illinois Pollution Control Board, please find the original and nine true and correct copies of the Administrative Citation Package, consisting of the Administrative Citation, the inspector's Affidavit, and the inspector's Illinois Environmental Protection Agency Open Dump Inspection Checklist, issued to the above-referenced respondent(s).

On this date, a copy of the Administrative Citation Package was sent to the Respondent(s) via Certified Mail. As soon as I receive the return receipt, I will promptly file a copy with you, so that the Illinois Pollution Control Board may calculate the thirty-five (35) day appeal period for purposes of entering a default judgment in the event the Respondent(s) fails or elects not to file a petition for review contesting the Administrative Citation.

If you have any questions or concerns, please do not hesitate to contact me at the number above. Thank you for your cooperation.

Sincerely,

Michelle M. Ryan Assistant Counsel

Enclosures

 ELICIONSTICS
 ROCKFORD – 4302 North Main Street, Rockford, IL 61103 – (815) 987-7760
 • DES PLAINES – 9511 W. Harrison St., Des Plaines, IL 60016 – (847) 294-4000

 ELGIN – 595 South State, Elgin, IL 60123 – (847) 608-3131
 • DES PLAINES – 9511 W. Harrison St., Des Plaines, IL 60016 – (847) 294-4000

 BUREAU OF LAND - PEORIA – 7620 N. University St., Peoria, IL 61614 – (309) 693-5462
 • CHAMPAIGN – 2125 South First Street, Champaign, IL 61820 – (217) 278-5800

 SPRINGFIELD – 4500 S. Sixth Street Rd., Springfield, IL 62706 – (217) 786-6892
 • COLLINSVILLE – 2009 Mall Street, Collinsville, IL 62234 – (618) 346-5120

 MARION – 2309 W. Main St., Suite 116, Marion, IL 62959 – (618) 993-7200
 • COLLINSVILLE – 2009 Mall Street, Collinsville, IL 62234 – (618) 346-5120

# BEFORE THE ILLINOIS POLLUTION CONTROL BOARD ECEIVED CLERK'S OFFICE

# ADMINISTRATIVE CITATION

JUL 1 5 2008

STATE OF ILLINOIS **Pollution Control Board** 

Complainant,

PROTECTION AGENCY,

ILLINOIS ENVIRONMENTAL

v.

ORIGINAL AC 09-3

(IEPA No. 86-08-AC)

FRANK H. & MARY LOU RECORD and FRANK ) RECORD d/b/a QUALITY DISPOSAL,

Respondents.

# **NOTICE OF FILING**

)

)

To: Frank and Mary Lou Record 31011 N. County Hwy 2 Ellisville, Illinois 61431

Frank H. Record d/b/a Quality Disposal 334 E. Fort Street Farmington, Illinois 61531

PLEASE TAKE NOTICE that on this date I mailed for filing with the Clerk of the Pollution

Control Board of the State of Illinois the following instrument(s) entitled ADMINISTRATIVE

CITATION, AFFIDAVIT, and OPEN DUMP INSPECTION CHECKLIST.

Respectfully submitted, Michelle M. Ryan

Special Assistant Attorney General

Illinois Environmental Protection Agency 1021 North Grand Avenue East P.O. Box 19276 Springfield, Illinois 62794-9276 (217) 782-5544

Dated: July 9, 2008

THIS FILING SUBMITTED ON RECYCLED PAPER

# BEFORE THE ILLINOIS POLLUTION CONTROL BOARD

# ADMINISTRATIVE CITATION

ILLINOIS ENVIRONMENTAL PROTECTION AGENCY,

Complainant,

۷.

FRANK H. & MARY LOU RECORD and FRANK RECORD d/b/a QUALITY DISPOSAL, AC 09-3

(IEPA No. 86-08-AC)

ORIGINAL

Respondents.

#### JURISDICTION

)

This Administrative Citation is issued pursuant to the authority vested in the Illinois Environmental Protection Agency by Section 31.1 of the Illinois Environmental Protection Act, 415 ILCS 5/31.1 (2006).

### FACTS

1. That Frank H. and Mary Lou Record are the present owners and Frank H. Record d/b/a Quality Disposal is the current operator ("Respondents") of a facility located at 334 East Fort Street, Farmington, Fulton County, Illinois. The property is commonly known to the Illinois Environmental Protection Agency as Record Property.

2. That said facility is an open dump operating without an Illinois Environmental Protection Agency Operating Permit and is designated with Site Code No. 0578100005.

3. That Respondents have owned/operated said facility at all times pertinent hereto.

4. That on June 3, 2008, Robert J. Wagner of the Illinois Environmental Protection Agency's Peoria Regional Office inspected the above-described facility. A copy of his inspection report setting forth the results of said inspection is attached hereto and made a part hereof.



JUL 1 5 2008

STATE OF ILLINOIS Pollution Control Board

#### **VIOLATIONS**

Based upon direct observations made by Robert Wagner during the course of his June 3, 3008 inspection of the above-named facility, the Illinois Environmental Protection Agency has determined that Respondents have violated the Illinois Environmental Protection Act (hereinafter, the "Act") as follows:

- (1) That Respondents caused or allowed the open dumping of waste in a manner resulting in litter, a violation of Section 21(p)(1) of the Act, 415 ILCS 5/21(p)(1) (2006).
- (2) That Respondents caused or allowed the open dumping of waste in a manner resulting in deposition of general construction or demolition debris; or clean construction or demolition debris, a violation of Section 21(p)(7) of the Act, 415 ILCS 5/21(p)(7) (2006).

#### CIVIL PENALTY

On August 18, 2005, the Board found Mary Lou and Frank Record in violation of Sections 21(p)(1) and (3) of the Act in AC 04-6.

Because this Administrative Citation addresses a second or subsequent violation of Section 21(p)(1) of the Act, pursuant to Section 42(b)(4-5) of the Act, 415 ILCS 5/42(b)(4-5) (2006), Respondents are subject to a civil penalty of Three Thousand Dollars (\$3,000.00). Pursuant to Section 42(b)(4-5) of the Act, 415 ILCS 5/42(b)(2006), Respondents are subject to a civil penalty of One Thousand Five Hundred Dollars (\$1,500) for the violation of Section 21(p)(7), for a total of Four Thousand Five Hundred Dollars (\$4,500.00). If Respondents elect not to petition the Illinois Pollution Control Board, the statutory civil penalty specified above shall be due and payable no later than August 15, 2008, unless otherwise provided by order of the Illinois Pollution Control Board.

If Respondents elect to contest this Administrative Citation by petitioning the Illinois Pollution Control Board in accordance with Section 31.1 of the Act, 415 ILCS 5/31.1 (2006), and if the Illinois Pollution Control Board issues a finding of violation as alleged herein, after an adjudicatory hearing, Respondents shall be assessed the associated hearing costs incurred by the Illinois Environmental Protection Agency and the Illinois Pollution Control Board. Those hearing costs shall be assessed in addition to the One Thousand Five Hundred Dollar (\$1,500.00) statutory civil penalty for each violation.

Pursuant to Section 31.1(d)(1) of the Act, 415 ILCS 5/31.1(d)(1) (2006), if Respondents fail to petition or elect not to petition the Illinois Pollution Control Board for review of this Administrative Citation within thirty-five (35) days of the date of service, the Illinois Pollution Control Board shall adopt a final order, which shall include this Administrative Citation and findings of violation as alleged herein, and shall impose the statutory civil penalty specified above.

When payment is made, Respondents check shall be made payable to the Illinois Environmental Protection Trust Fund and mailed to the attention of Fiscal Services, Illinois Environmental Protection Agency, 1021 North Grand Avenue East, P.O. Box 19276, Springfield, Illinois 62794-9276. Along with payment, Respondents shall complete and return the enclosed Remittance Form to ensure proper documentation of payment.

If any civil penalty and/or hearing costs are not paid within the time prescribed by order of the Illinois Pollution Control Board, interest on said penalty and/or hearing costs shall be assessed against the Respondents from the date payment is due up to and including the date that payment is received. The Office of the Illinois Attorney General may be requested to initiate proceedings against Respondents in Circuit Court to collect said penalty and/or hearing costs, plus any interest accrued.

3

#### PROCEDURE FOR CONTESTING THIS ADMINISTRATIVE CITATION

Respondents have the right to contest this Administrative Citation pursuant to and in accordance with Section 31.1 of the Act, 415 ILCS 5/31/1 (2006). If Respondents elect to contest this Administrative Citation, then Respondents shall file a signed Petition for Review, including a Notice of Filing, Certificate of Service, and Notice of Appearance, with the Clerk of the Illinois Pollution Control Board, State of Illinois Center, 100 West Randolph, Suite 11-500, Chicago, Illinois 60601. A copy of said Petition for Review shall be filed with the Illinois Environmental Protection Agency's Division of Legal Counsel at 1021 North Grand Avenue East, P.O. Box 19276, Springfield, Illinois 62794-9276. Section 31.1 of the Act provides that any Petition for Review shall be filed within thirty-five (35) days of the date of service of this Administrative Citation or the Illinois Pollution Control Board shall enter a default judgment against the Respondents.

Dangles P. Scott lighting Douglas P. Scott, Director

Date: 7908

Illinois Environmental Protection Agency

Prepared by:

Susan E. Konzelmann, Legal Assistant Division of Legal Counsel Illinois Environmental Protection Agency 1021 North Grand Avenue East P.O. Box 19276 Springfield, Illinois 62794-9276 (217) 782-5544

ORIGINAL CLERKS OFFICE ED

### **REMITTANCE FORM**

) ) )

STATE OF ILLINOIS **Pollution Control Board** 

ILLINOIS ENVIRONMENTAL
PROTECTION AGENCY,

Complainant,

v.

AC 09-3

(IEPA No. 86-08-AC)

FRANK H. & MARY LOU RECORD and
FRANK RECORD d/b/a QUALITY
DISPOSAL,

Respondents.

FACILITY:	Record Property	SITE CODE NO .:	0578100005
COUNTY:	Fulton	CIVIL PENALTY:	\$4,500.00

)

#### DATE OF INSPECTION: June 3, 2008

DATE REMITTED:

SS/FEIN NUMBER:

SIGNATURE:

# NOTE

Please enter the date of your remittance, your Social Security number (SS) if an individual or Federal Employer Identification Number (FEIN) if a corporation, and sign this Remittance Form. Be sure your check is enclosed and mail, along with Remittance Form, to Illinois Environmental Protection Agency, Attn.: Fiscal Services, P.O. Box 19276, Springfield, Illinois 62794-9276.

ORIGINAL RECEIVE

JUL 1 5 2008 ILLINOIS ENVIRONMENTAL PROTECTION AGENCY STATE OF ILLINOIS Pollution Control Board

AFFIDAVIT

IN THE MATTER OF:

RESPONDENT

A c09.3 ) ) ) ) ) IEPA DOCKET NO. ) ) ) ) )

Affiant, Robert J. Wagner, being first duly sworn, voluntarily deposes and states as follows:

Affiant is a field inspector employed by the Land 1. Pollution Control Division of the Illinois Environmental Protection Agency and has been so employed at all times pertinent hereto.

2. On June 3, 2008, between 8:30 a.m. and 9:00

a.m., Affiant conducted an inspection of the open dump in Fulton County, Illinois, known as Record Property, Illinois Environmental Protection Agency Site No. 0578100005.

Affiant inspected said Record Property open dumpsite 3. by an on-site inspection, which included walking the site and photographing the site.

4. As a result of the activities referred to in Paragraphs 3 above, Affiant completed the Inspection Report form attached hereto and made a part hereof, which, to the best of Affiant's knowledge and belief, is an accurate representation of Affiant's observations and factual conclusions with respect to Record Property open dump.

Subscribed and Sworn to before
me this 18th day of June, 2008

nola A Graves

Notary Public

"OFFICIAL SEAL" Nola A. Graves Notary Public, State of Illinois My Commission Expires 2/21/2014

# ILLINOIS ENVIRONMENTAL PROTECTION AGENCY Open Dump Inspection Checklist

County:	Fulton	LPC#: 0578100005 Region: 3 - Peoria			
Location/S	ite Name:	Farmington / Record Property			
Date:	06/03/2008	Time: From 8:30 AM To 9 AM Previous Inspection Date: 05/10/19	94		
Inspector(s	s): Robert	J. Wagner Weather: 75 F , Cloudy, Rain			
No. of Pho	tos Taken: #	27 Est. Amt. of Waste: 107 yds <sup>3</sup> Samples Taken: Yes # No			
Interviewe	d: No On	e Onsite Complaint #: C-2008-065-P			
Latitude:	N40.68687	Longitude: W090.02328 Collection Point Description: Center of Site -			
(Example: I	.at.: 41.26493	Long.: -89.38294) Collection Method: GPS -			
Responsib Mailing Ad and Phone	•	Frank H. Record d/b/a Quality Disposal 334 E. Fort Street Farmington, Illinois 61531 (309) 245-0703 Frank and Mary Lou Record 31011 N. County-Hev/2 EIVE Filipsville, Illinois, 604264K'S OFFIC (309) 293-5205 JUL 1 5 2008 STATE OF ILLING Pollution Control B			
	SECTION	DESCRIPTION	VIOL		
	ILL	INOIS ENVIRONMENTAL PROTECTION ACT REQUIREMENTS			
1.	9(a)	CAUSE, THREATEN OR ALLOW AIR POLLUTION IN ILLINOIS			
2.	9(c)	CAUSE OR ALLOW OPEN BURNING			
3.	12(a)	CAUSE, THREATEN OR ALLOW WATER POLLUTION IN ILLINOIS			
4.	12(d)	CREATE A WATER POLLUTION HAZARD			
5.	21(a)	CAUSE OR ALLOW OPEN DUMPING			
6.	21(d)	CONDUCT ANY WASTE-STORAGE, WASTE-TREATMENT, OR WASTE- DISPOSAL OPERATION:			
	(1)	Without a Permit	$\square$		
	(2)	In Violation of Any Regulations or Standards Adopted by the Board	$\square$		
7.	21(e)	DISPOSE, TREAT, STORE, OR ABANDON ANY WASTE, OR TRANSPORT ANY WASTE INTO THE STATE AT/TO SITES NOT MEETING REQUIREMENTS OF ACT			
8.	21(p)	CAUSE OR ALLOW THE OPEN DUMPING OF ANY WASTE IN A MANNER WHICH RESULTS IN ANY OF THE FOLLOWING OCCURRENCES AT THE DUMP SITE:			
	(1)	Litter			
-	(2)	Scavenging			
	(3)	Open Burning			
	(4)	Deposition of Waste in Standing or Flowing Waters			
	(5)	Proliferation of Disease Vectors			
	(6)	Standing or Flowing Liquid Discharge from the Dump Site			

# LPC # 0578100005

pectic	on Date: 00	6/03/2008	
	(7)	Deposition of: (i) General Construction or Demolition Debris as defined in Section 3.160(a); or (ii) Clean Construction or Demolition Debris as defined in Section 3.160(b)	$\triangleright$
9.	55(a)	NO PERSON SHALL:	
	(1)	Cause or Allow Open Dumping of Any Used or Waste Tire	$\triangleright$
	(2)	Cause or Allow Open Burning of Any Used or Waste Tire	
		35 ILLINOIS ADMINISTRATIVE CODE REQUIREMENTS SUBTITLE G	
10.	812.101(a)	FAILURE TO SUBMIT AN APPLICATION FOR A PERMIT TO DEVELOP AND OPERATE A LANDFILL	$\square$
11.	722.111	HAZARDOUS WASTE DETERMINATION	
12.	808.121	SPECIAL WASTE DETERMINATION	
13.	809.302(a)	ACCEPTANCE OF SPECIAL WASTE FROM A WASTE TRANSPORTER WITHOUT A WASTE HAULING PERMIT, UNIFORM WASTE PROGRAM REGISTRATION AND PERMIT AND/OR MANIFEST	Γ
		OTHER REQUIREMENTS	
14.		APPARENT VIOLATION OF: ( ) PCB; ( ) CIRCUIT COURT CASE NUMBER: ORDER ENTERED ON:	
15.	OTHER:		

Informational Notes

- 1. [Illinois] Environmental Protection Act: 415 ILCS 5/4.
- 2. Illinois Pollution Control Board: 35 Ill. Adm. Code, Subtitle G.
- Statutory and regulatory references herein are provided for convenience only and should not be construed as legal conclusions of the Agency or as limiting the Agency's statutory or regulatory powers. Requirements of some statutes and regulations cited are in summary format. Full text of requirements can be found in references listed in 1. and 2. above.
- 4. The provisions of subsection (p) of Section 21 of the [Illinois] Environmental Protection Act shall be enforceable either by administrative citation under Section 31.1 of the Act or by complaint under Section 31 of the Act.
- 5. This inspection was conducted in accordance with Sections 4(c) and 4(d) of the [Illinois] Environmental Protection Act: 415 ILCS 5/4(c) and (d).
- 6. Items marked with an "NE" were not evaluated at the time of this inspection.

### Narrative

On June 3, 2008, this author (Robert J. Wagner) conducted an Open Dump inspection at property owned by Frank and Mary Lou Record. The property is located approximately 1 miles south west of Farmington, Illinois on County 24 Highway (see attached map). The inspection was a result of a citizen's complaint (C-2008-065-P). Frank Record owns and operates a garbage disposal business called Quality Disposal Company. The complainant stated that Quality Disposal is dumping the remains of a demolished house on Frank Records property.

### Site History

On March 3, 1994, an inspection was conducted at Frank and Mary Lou Record's property where Quality Disposal stores the company's garbage trucks and roll off boxes. This property had the file heading Record Property, IEPA Site Number 0578100005. Mr. Record received an Administrative Citation for \$500 dollars from the Agency for the following violation of the Act 21(a), 21(d), 21(p)(1) and 807.202 of the Regulations. On May 10, 1994 a re inspection took place at the property. No violations were observed.

### Inspection

For the purpose of this report the property has been divided into three areas. These areas will be used to describe the different waste disposal sites on the property. They are as follows; Area 1, Area 2, and Area 3.

## Area 1

Upon arrival this author proceeded to walk and photograph the property. Area 1 is located in the driveway of the property (see site sketch). Photographs 1, 2, 3, 4, 5, 6, 7, 8, 9, 10, 11, 12, 13, 14, and 15 show a pile of general construction debris. The general construction debris consisted of red brick commingled with concrete block, chunks of concrete, splinters of processed wood, a piece of electrical conduit and chunks of concrete with protruding metal bars. The pile of general construction debris was in a circular pattern and was approximately 40 feet long by 5 feet wide by 1 foot high in size (7 yd<sup>3</sup>).

#### Area 2

Area 2 is located in the southern portion of the property (see site sketch). Photographs 16 and 17 show a roll off box that contained chunks of concrete with protruding metal bars. The roll off box was not covered. This author estimates the roll off box to be 20 yd<sup>3</sup>. The roll off box was labeled Quality Disposal Company. Photograph 18 shows another 20 yd<sup>3</sup> roll off box full of scrap metal. Photograph 19 shows a garbage truck. For the purpose of this report the garbage truck will be referred to as Garbage Truck #1 (see site sketch). The photograph shows Garbage Truck #1's rear loader hopper full of waste.

rear loader box to see if it was full of waste. This author estimates the amount of waste in the rear loader hopper to be approximately  $1 \text{ yd}^3$ .

## Area 3

Area 3 is located in the eastern portion of the property (see site sketch). Photograph 20 shows a pile of carpet and two tires. The pile of carpet was approximately 6 feet long by 6 feet wide by 2 foot high in size (2 vd3). Photographs 21 and 22 show a rear loader box full of waste paper and plastic. The rear loader hopper was missing exposing its contents to the open air. The waste in the rear loader box had vegetative growth protruding from it. This author estimates the waste material in the rear loader box was approximately 15 feet long by 10 feet wide by 7 foot high in size (38 yd3). Photograph 23 shows approximately 12 tires. Photographs 24 and 25 show a garbage truck. For the purpose of this report the garbage truck will be referred to as Garbage Truck #2 (see site sketch). The photograph shows Garbage Truck #2's loader box. The loader box was full of waste. The rear loader hopper on the box was missing exposing its contents to the open air. This author estimates the waste material in the rear loader box was approximately 15 feet long by 10 feet wide by 7 foot high in size (38 yd3). The waste in the rear loader box had vegetative growth protruding from it. It appears some waste has fallen out of the box and onto the ground in the area behind Garbage Truck #2. Photographs 26 and 27 show a pile of general construction debris. The pile consisted of shingles, processed wood, plastic containers, paper, and a chair. The pile was approximately 6 feet long by 5 feet wide by 1 foot high in size  $(1 \text{ yd}^3)$ .

Quality Disposal Company's is owned and operated by Frank Record. This author estimates there is  $107 \text{ yd}^3$  of waste material deposited or being stored on the property. This author departed the site at 9 AM.

The following alleged violations were observed and indicated on the open dump inspection checklist:

1. Pursuant to Section 21(a) of the {Illinois} Environmental Protection Act (415 ILCS 5/21(a)), no person shall cause or allow the open dumping of any waste.

A violation of Section 21(a) is alleged for the following reason: Evidence of open dumping of waste was observed during the inspection.

Pursuant to Section 21(d)(1) of the {Illinois} Environmental Protection Act (415 ILCS 5/21(d)(1)), no person shall conduct any waste-storage, waste-treatment, or waste-disposal operation without a permit granted by the Agency or in violation of any conditions imposed by such permit.

A violation of Section 21(d)(1) is alleged for the following reason: Waste was disposed without a permit granted by the Illinois EPA.

3. Pursuant to Section 21(d)(2) of the {Illinois} Environmental Protection Act (415 ILCS 5/21(d)(2)), no person shall conduct any waste-storage, waste-treatment, or waste-disposal operation in violation of any regulations or standards adopted by the Board under this Act.

A violation of Section 21(d)(2) is alleged for the following reason: A waste disposal operation was conducted in violation of regulations adopted by the Illinois Pollution Control Board.

4. Pursuant to Section 21(e) of the {Illinois} Environmental Protection Act (415 ILCS 5/21(e)), no person shall dispose, treat, store or abandon any waste, or transport any waste into this State for disposal, treatment, storage or abandonment, except at a site or facility which meets the requirements of this Act and of regulations and standards thereunder.

A violation of Section 21(e) is alleged for the following reason: Waste was disposed at this site which does not meet the requirements of the Act and regulations thereunder.

5. Pursuant to Section 21(p)(1) of the {Illinois} Environmental Protection Act (415 ILCS 5/21(p)(1)), no person shall, in violation of subdivision (a) of this Section, cause or allow the open dumping of any waste in a manner which results in litter.

The prohibitions specified in this subsection (p) shall be enforceable by the Agency either by administrative citation under Section 31.1 of this Act or as otherwise provided by this Act. The specific prohibitions in this subsection do not limit the power of the Board to establish regulations or standards applicable to open dumping.

A violation of Section 21(p)(1) is alleged for the following reason: The open dumping of waste was caused or allowed in a manner which resulted in litter.

6. Pursuant to Section 21(p)(7) of the {Illinois} Environmental Protection Act (415 ILCS 5/21(p)(7)) no person shall cause or allow the open dumping of waste in a manner that results in deposition of (i) general construction or demolition debris as defined in Section 3.160(a) of this Act; or (ii) clean construction or demolition debris as defined in Section 3.160(b) of this Act.

A violation of Section 21(p)(7) is alleged for the following reason: The open dumping of waste was caused or allowed in a manner which resulted in deposition of general or clean construction or demolition debris.

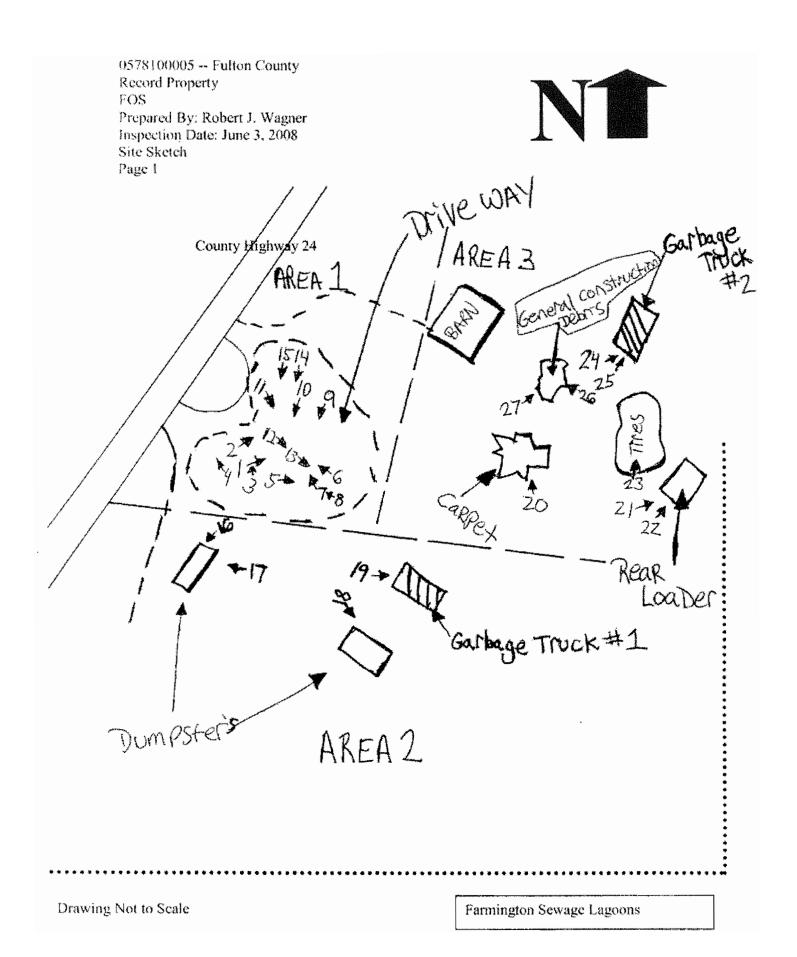
7. Pursuant to Section 55(a)(1) of the {Illinois} Environmental Protection Act (415 ILCS 5/55(a)(1)), no person shall cause or allow the open dumping of any used or waste tire.

A violation of Section 55(a)(1) is alleged for the following reason: Evidence of open dumping of used or waste tires was observed during the inspection.

8. Pursuant to 35 Ill. Adm. Code 812.101(a), all persons, except those specifically exempted by Section 21(d) of the {Illinois} Environmental Protection Act, shall submit to the Agency an application for a permit to develop and operate a landfill.

A violation of 35 Ill. Adm. Code 812.101(a) is alleged for the following reason: A waste disposal site was operated without submitting to the Illinois EPA an application for a permit to develop and operate a landfill.





DATE: June 3, 2008

TIME: 8:37 AM

PHOTOGRAPHED BY: Robert J. Wagner

DIRECTION: Photograph taken toward the northeast.

PHOTOGRAPH NUMBER: 1

PHOTOGRAPH FILE NAME: 0578100005~06032008-001.jpg

COMMENTS: The photograph shows chunks of concrete.

DATE: June 3, 2008

TIME: 8:37 AM

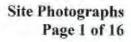
PHOTOGRAPHED BY: Robert J. Wagner

**DIRECTION:** Photograph taken toward the north.

PHOTOGRAPH NUMBER: 2

PHOTOGRAPH FILE NAME: 0578100005-06032008-002.jpg

COMMENTS: The photograph shows red brick commingled with concrete block, and chunks of concrete.





**DATE:** June 3, 2008

TIME: 8:37 AM

PHOTOGRAPHED BY: Robert J. Wagner

**DIRECTION:** Photograph taken toward the northwest.

**PHOTOGRAPH NUMBER: 3** 

PHOTOGRAPH FILE NAME: 0578100005~06032008-003.jpg

COMMENTS: The photograph shows red brick commingled with concrete block, and chunks of concrete.



Site Photographs

Page 2 of 16

DATE: June 3, 2008

TIME: 8:37 AM

PHOTOGRAPHED BY: Robert J. Wagner

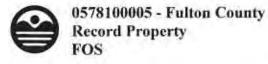
DIRECTION: Photograph taken toward the northwest.

**PHOTOGRAPH NUMBER: 4** 

PHOTOGRAPH FILE NAME: 0578100005~06032008-004.jpg

COMMENTS: The photograph shows red brick commingled with concrete block, and chunks of concrete.





DATE: June 3, 2008

TIME: 8:37 AM


PHOTOGRAPHED BY: Robert J. Wagner

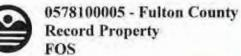
DIRECTION: Photograph taken toward the east.

PHOTOGRAPH NUMBER: 5

PHOTOGRAPH FILE NAME: 0578100005~06032008-005.jpg

**COMMENTS:** The photograph shows red brick commingled with concrete block, and chunks of concrete. Site Photographs Page 3 of 16





DATE: June 3, 2008

TIME: 8:38 AM

PHOTOGRAPHED BY: Robert J. Wagner

DIRECTION: Photograph taken toward the west.

**PHOTOGRAPH NUMBER: 6** 

PHOTOGRAPH FILE NAME: 0578100005~06032008-006.jpg

COMMENTS: The photograph shows red brick commingled with concrete block, chunks of concrete and splinters of processed wood.

DATE: June 3, 2008

TIME: 8:38 AM

PHOTOGRAPHED BY: Robert J. Wagner

DIRECTION: Photograph taken toward the west.

PHOTOGRAPH NUMBER: 7

PHOTOGRAPH FILE NAME: 0578100005~06032008-007.jpg

COMMENTS: The photograph shows red brick commingled with concrete block, and chunks of concrete.





DOCUMENT FILE NAME: 0578100005~06032008.doc Site Photographs Page 4 of 16

DATE: June 3, 2008

TIME: 8:38 AM

PHOTOGRAPHED BY: Robert J. Wagner

DIRECTION: Photograph taken toward the west.

**PHOTOGRAPH NUMBER: 8** 

PHOTOGRAPH FILE NAME: 0578100005-06032008-008.jpg

COMMENTS: The photograph shows red brick commingled with concrete block, chunks of concrete and splinters of processed wood.

DATE: June 3, 2008

TIME: 8:39 AM

PHOTOGRAPHED BY: Robert J. Wagner

DIRECTION: Photograph taken toward the south.

**PHOTOGRAPH NUMBER: 9** 

PHOTOGRAPH FILE NAME: 0578100005-06032008-009.jpg

COMMENTS: The photograph shows red brick commingled with concrete block, chunks of concrete and electrical conduit.



Site Photographs Page 5 of 16



DATE: June 3, 2008

TIME: 8:39 AM

PHOTOGRAPHED BY: Robert J. Wagner

**DIRECTION:** Photograph taken toward the south.

PHOTOGRAPH NUMBER: 10

PHOTOGRAPH FILE NAME: 0578100005-06032008-010.jpg

COMMENTS: The photograph shows red brick commingled with concrete block, and chunks of concrete with protruding metal bars.

TIME: 8:40 AM

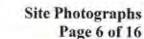
PHOTOGRAPHED BY: Robert J. Wagner

DIRECTION: Photograph taken toward the southeast.

PHOTOGRAPH NUMBER: 11

PHOTOGRAPH FILE NAME: 0578100005-06032008-011.jpg

COMMENTS: The photograph shows red brick commingled with concrete block, and chunks of concrete.









DATE: June 3, 2008



DATE: June 3, 2008

TIME: 8:40 AM

PHOTOGRAPHED BY: Robert J. Wagner

**DIRECTION:** Photograph taken toward the southeast.

PHOTOGRAPH NUMBER: 12

PHOTOGRAPH FILE NAME: 0578100005-06032008-012.jpg

COMMENTS: The photograph shows red brick commingled with concrete block, chunks of concrete and splinters of processed wood.

DATE: June 3, 2008

TIME: 8:41 AM

PHOTOGRAPHED BY: Robert J. Wagner

DIRECTION: Photograph taken toward the southeast.

**PHOTOGRAPH NUMBER: 13** 

PHOTOGRAPH FILE NAME: 0578100005~06032008-013.jpg

COMMENTS: The photograph shows red brick commingled with concrete block, chunks of concrete and splinters of processed wood.



Site Photographs

Page 7 of 16

DOCUMENT FILE NAME: 0578100005-06032008.doc

Site Photographs Page 8 of 16

DATE: June 3, 2008

TIME: 8:41 AM

PHOTOGRAPHED BY: Robert J. Wagner

DIRECTION: Photograph taken toward the south.

**PHOTOGRAPH NUMBER: 14** 

PHOTOGRAPH FILE NAME: 0578100005~06032008-014.jpg

COMMENTS: The photograph shows red brick commingled with concrete block, and chunks of concrete with protruding metal bars.

DATE: June 3, 2008

TIME: 8:41 AM

PHOTOGRAPHED BY: Robert J. Wagner

**DIRECTION:** Photograph taken toward the south.

PHOTOGRAPH NUMBER: 15

PHOTOGRAPH FILE NAME: 0578100005~06032008-015.jpg

COMMENTS: The photograph shows red brick commingled with concrete block, and chunks of concrete with protruding metal bars.



**DATE:** June 3, 2008

**TIME: 8:42 AM** 

PHOTOGRAPHED BY: Robert J. Wagner

**DIRECTION:** Photograph taken toward the south.

#### PHOTOGRAPH NUMBER: 16

**PHOTOGRAPH FILE NAME:** 0578100005~06032008-016.jpg

**COMMENTS:** The photograph shows a dumpster full of chunks of concrete with protruding metal bars.

DATE: June 3, 2008

TIME: 8:45 AM


PHOTOGRAPHED BY: Robert J. Wagner

**DIRECTION:** Photograph taken toward the southwest.

PHOTOGRAPH NUMBER: 17

**PHOTOGRAPH FILE NAME:** 0578100005~06032008-017.jpg

**COMMENTS:** The photograph shows a dumpster full of chunks of concrete with protruding metal bars.







DATE: June 3, 2008

TIME: 8:46 AM

PHOTOGRAPHED BY: Robert J. Wagner

DIRECTION: Photograph taken toward the northeast.

PHOTOGRAPH NUMBER: 18

PHOTOGRAPH FILE NAME: 0578100005~06032008-018.jpg

COMMENTS: The photograph shows a dumpster full of scrap metal.

DATE: June 3, 2008

TIME: 8:46 AM

PHOTOGRAPHED BY: Robert J. Wagner

DIRECTION: Photograph taken toward the east.

**PHOTOGRAPH NUMBER: 19** 

PHOTOGRAPH FILE NAME: 0578100005-06032008-019.jpg

COMMENTS: The photograph shows a garbage truck full of waste.



Site Photographs

Page 10 of 16



DOCUMENT FILE NAME: 0578100005--06032008.doc



Site Photographs Page 11 of 16

DATE: June 3, 2008

TIME: 8:47 AM

PHOTOGRAPHED BY: Robert J. Wagner

DIRECTION: Photograph taken toward the north.

**PHOTOGRAPH NUMBER: 20** 

PHOTOGRAPH FILE NAME: 0578100005~06032008-020.jpg

COMMENTS: The photograph shows a pile carpet and tires.

DATE: June 3, 2008

TIME: 8:48 AM

PHOTOGRAPHED BY: Robert J. Wagner

DIRECTION: Photograph taken toward the northeast.

**PHOTOGRAPH NUMBER: 21** 

PHOTOGRAPH FILE NAME: 0578100005~06032008-021.jpg

**COMMENTS:** The photograph shows the rear loader of a garbage truck. The rear loader was full of waste with the consistence of paper and plastic. The waste had vegetative growth protruding from it. Also pictured are tires.





DATE: June 3, 2008

TIME: 8:48 AM

PHOTOGRAPHED BY: Robert J. Wagner

DIRECTION: Photograph taken toward the north.

**PHOTOGRAPH NUMBER: 22** 

PHOTOGRAPH FILE NAME: 0578100005-06032008-022.jpg

**COMMENTS:** The photograph shows the rear loader of a garbage truck. The rear loader was full of waste with the consistence of paper and plastic. The waste had vegetative growth protruding from it.



Site Photographs

Page 12 of 16



DATE: June 3, 2008

TIME: 8:48 AM


PHOTOGRAPHED BY: Robert J. Wagner

DIRECTION: Photograph taken toward the north.

**PHOTOGRAPH NUMBER: 23** 

PHOTOGRAPH FILE NAME: 0578100005-06032008-023.jpg

**COMMENTS:** The photograph shows a pile of tires.





Site Photographs Page 14 of 16

DATE: June 3, 2008

TIME: 8:48 AM

PHOTOGRAPHED BY: Robert J. Wagner

**DIRECTION:** Photograph taken toward the northeast.

**PHOTOGRAPH NUMBER: 24** 

PHOTOGRAPH FILE NAME: 0578100005~06032008-024.jpg

**COMMENTS:** The photograph shows a garbage truck. The garbage truck's rear loader. It was full of waste with the consistence of paper and plastic. The waste had vegetative growth protruding from it.





DATE: June 3, 2008

TIME: 8:48 AM

PHOTOGRAPHED BY: Robert J. Wagner

**DIRECTION:** Photograph taken toward the north.

**PHOTOGRAPH NUMBER: 25** 

PHOTOGRAPH FILE NAME: 0578100005~06032008-025.jpg

**COMMENTS:** The photograph shows a garbage truck. The garbage truck's rear loader. It was full of waste with the consistence of paper and plastic. The waste had spilled out on to the ground in the area. The waste had vegetative growth protruding from it. Site Photographs Page 15 of 16





DATE: June 3, 2008

TIME: 8:49 AM

PHOTOGRAPHED BY: Robert J. Wagner

DIRECTION: Photograph taken toward the north.

**PHOTOGRAPH NUMBER: 26** 

PHOTOGRAPH FILE NAME: 0578100005-06032008-026.jpg

**COMMENTS:** The photograph shows shingles, processed wood, plastic containers, paper, and a chair.

DATE: June 3, 2008

TIME: 8:49 AM

PHOTOGRAPHED BY: Robert J. Wagner

**DIRECTION:** Photograph taken toward the north.

PHOTOGRAPH NUMBER: 27

PHOTOGRAPH FILE NAME: 0578100005~06032008-027.jpg

COMMENTS: The photograph shows shingles, processed wood, plastic containers, paper, and a chair.





Site Photographs Page 16 of 16

DOCUMENT FILE NAME: 0578100005-06032008.doc The Grantors, John C. RECORD and IDA M. RECORD, husband and wife, insividually, each in his and her own right and as spouse of the other.

al the	City of	Farmington	in the	County	el	Fulton
and State of		Illinois	1.2015		for the	-
and other		ONE (1	1.00)			Dell

and Warrant to FRANKLIN RECORD and MARY LOU RECORD, husband and wife. Convey In joint tenancy and not in tenancy in common,

#### of the Village of Ellisyfile

#### County of Fulton

94

and State of 111inois TRACT L:

the following described Real Estates to-selo,

THE SOUTHWEST QUARTER OF SECTION NUMBER WINE (9), ENCEPT A TRACT KNOWN AS PLEASANT MILL CEMETERY; ALSO THE SOUTH SIXTY (50) ACRESS OF THE WORTHWEST QUARTER OF SECTION HIME (9), EXCEPT A TRACT DESCRIPED AS FOLLOWS; Beginning at the center of Section Hime (9), running thence North 1° 07' East along the North and South Center Time of said Section Nine (9) & distance of 990 feet, thence North 68' 58' Mest a distance of 849,04 feet, thence South 29' 19' East a distance of 761,96 feet, thence South 53' 15' East a distance of 569,51 feet to the Point of Baginning; ALL OF SAID LANGS PEING IN TONNSMIP EIGHT (8) MORTH, RANGE FOUR (4) EASY OF THE FOURTH PRINCIPAL MERIDIAN STUATED IN THE COUNTY OF FULTON AND STATE OF ILLINGIS; EXCEPTING COAL AND COAL RIGHTS AS PREVIOUSLY CONVEYED, RESERVED OR EXCEPTED AND ALL RIGHTS AND EASEMENTS IN FAVOR OF SAID MINERAL ESTATE.

#### TRACT 11:

ALL THAT PART OF LOT A IN THE MEST HALF OF SECTION ELEVEN (11) WHICH LIES SOUTH OF A LINE 1908 FEET SOUTH OF THE NORTH LINE OF SAID SECTION ELEVEN AND RUNNING PARALLEL WITH SAID MORTH LINE EXCEPTING THE FORMER RIGHT-OF-WAY OF THE ILLINOIS CENTRAL ELECTRIC RABLWAY COMPANY. ALSO A PART OF THE SOUTHWEST OWARTER OF SECTION ELEVEN IN TOWSHIP EIGHT (B) MORTH, RANGE FOUR (4) LAST OF THE FOURTH PRINCIPAL MENTOIAN MORE PARTICULARLY DESCRIBED AS FOLLOWS, TG-NIT: Commencing at the Northmest Corner of the Southwest Quarter of the Southwest Guarter of said Section Eleven (11) running thence Southerly on the Section line 372,55 feet to an iron pin, thence North 85° 19° 22° East 778.12 feet to an from pin thence North 3° 58' 51° West 385,73 feet to an iron pin on the North line of the South 1/4 of Taxid Section Eleven (11), thence Mesterly 778,52 feet to the point of beginning, exclusive of thet portion being used for rosedway purposes, the right-of-way of the C.B.60. Railroad, and the former right of way of the lithing Central Rafiumy Company; ALL IN TOXASHIP EIGHT (8) WORTH, RANGE FOUR (4) EAST OF THE FOURTH FRINCIAL MERIDIAN, SITUATED IN THE COUNTY OF FULTOW AND STATE OF THE FOURTH FRINCIAL MERIDIAN, SITUATED IN FAVOR OF SAID MINERAL ESTATE. FAYOR OF SAID MINERAL ESTATE.

atuated in the County of Fulion and State of Illinois, hereby relaxing and waiving all rights under and by virtue of the Homestead Exemption Laws of this State.

Dated this 20th day st.	June. A D 1	90
John E. Record	- mus Inla M. Record	
JOHN C. RECORD	IDA W. RECORD	1000
	UEAL)	SEAL
and the second second	(IRAL)	GEAL
	ant	
	(ILAL)	- ISTAL
	dtau	INEAL
	THIS INSTRUMENT PREPARED BY: JOHN J. NCCARTHY Allorney of Late Shorth Build Street	

Canton, Illinois \$1520

10

JOHN C. MECORD and IDA M. RECORD

Sec.

÷ 11.4

TO FRANKLIN RECORD and MARY LOU RECORD

ER AL 1140 PASE 95

that JOHN C. RECORD and IDA M. RECORD, musband and wife, individually, each in his and her own right and at spouse of the other, personally known to us to be the same personS whoes ness? SYR sub-scribed to the foregoing instrument, appeared before se this day in person and acknowledged that they signed, easled and delivered the said instrument as Limit free and voluntary set for the uses and purposes therein set fosth, including the volumes and waiver of the right of homestand. Configuration and what the Poth say of June, General States - Being Alterna (SEAL) a.b. 1490. GAREEA SCHEMAN Basy hills the d hora Hy Co that. personally known to an to be the same whose name a the acribed to the foragoing instrument, appeared before as this day in person and acknowledged that signed, scaled and delivered the said instrument as free and voluntary act for the uses and purposed therein set forth. Including the release and weiver of the right of homestead. (SEAL) Given under my hand and mal this day of A.D. 19 My Cumilesion expires E 8. -1.4 STATE OF ILLINOIS, ) us. 1. COUNTY OF ) us. is and for said County, in the State aforesaid, do hereby certify personally known to we to be the same person whose name #idbr= scribed to the foregoing instrument, appeared before me this day in person and -acknowledged that signed, sealed and delivered the said instrument as iscluding the faluane and walver of the right of homesetad. (SEAL) Civen under my hand and seal this day of A.D. 15 My Commission supires This transaction exempt under STATE OF ILLINDIS ) NO. 91-40867 Section 4(e) of the Real Estate Transfer Tax Act SPACE COUNTY OF FULTOR 188. This instrument filed for record on the lat April A.D. 19 71 day of At 10:55 FOR o'clock A M. and recorded in Volume 1140 REVENUE of Land Percents at Page 94 <u>Rendal Recorder</u> County Chath and Recorder STAMPS BY. 75 Deputy Sand Tax Statement To: Franklin Record, R. R. Fl, Ellisville, Illinois 61431 Asturn to John J. McCarthy, 2 Morris Main Street, Conton. 1111nofs 51520 Pd \$ 151 A. 1. 12

# PROOF OF SERVICE

# JUL 1 5 2008

CLERK'S OFFIC

I hereby certify that I did on the 9th day of July 2008, send by Certifica MaDFREtumORSceipt Pollution Control Board

Requested, with postage thereon fully prepaid, by depositing in a United States Post Office Box a true

and correct copy of the following instrument(s) entitled ADMINISTRATIVE CITATION,

AFFIDAVIT, and OPEN DUMP INSPECTION CHECKLIST

To: Frank and Mary Lou Record 31011 N. County Hwy 2 Ellisville, Illinois 61431 Frank H. Record d/b/a Quality Disposal 334 E. Fort Street Farmington, Illinois 61531

and the original and nine (9) true and correct copies of the same foregoing instruments on the same

date by Certified Mail, Return Receipt Requested, with postage thereon fully prepaid

To: John Therriault, Clerk Pollution Control Board James R. Thompson Center 100 West Randolph Street, Suite 11-500 Chicago, Illinois 60601

Michelle M. Ryan Special Assistant Attorney General

Illinois Environmental Protection Agency 1021 North Grand Avenue East P.O. Box 19276 Springfield, Illinois 62794-9276 (217) 782-5544

THIS FILING SUBMITTED ON RECYCLED PAPER